agenda item 15.12
SAMPLE
will be edited for the
proposed joint MVCC
and TreePeople
Town Hall



# Central Huntington Park-Florence Firestone Community

9.13.2019

GREATER LOS ANGELES COUNTY
INTEGRATED REGIONAL WATER MANAGEMENT REGION



Funded by California Department of Water Resources and Prop 1

Greater Los Angeles County

Integrated Regional Water Management

Leadership Committee

WATER BOND 2014

and the second s

It's our water.

# TOOLKIT TABLE OF CONTENTS





### PROJECT BACKGROUND

What is WaterTalks?

IRWM Regions- How do we plan for water in California?

Project Overview- How is WaterTalks funded?

Funding- What sources of funding are available for water-related projects?



### WATER IN OUR ENVIRONMENT

Surface Water and Groundwater- Where does my rainwater go?

How do contaminants get into our water?

Watershed- What is a watershed?

Groundwater- Where does my groundwater come from?

Flooding- Am I at risk of flooding? (optional)

Access to Parks and Local Waterways- How clean are our lakes, streams, rivers, and beaches?

Where can I find parks and local waterways? (optional)

Existing Land Use- How does land use affect our water?

Capturing and Storing Water- How can we catch and store rainwater?



### **OUR TAP WATER**

Water Sources- Where does my tap water come from?

Drinking Water- How much water does one person drink? What is the cost of drinking water?

Tap Water Quality- How clean is my drinking water?

Water Service Provider- Who is my water service provider?

#### TEMPLATES:

- Event Flyer Template
- PowerPoint Presentation Template
- Agenda Template
- Sign-In Sheet Template
- Comment Cards

Additional resources available online at watertalks.csusb.edu

Prepared by:

Water Resources & Policy Initatives, California State University & PlaceWorks in collaboration with:

TreePeople and the Council for Watershed Health







## WHAT IS WATERTALKS?

**WaterTalks** is a public program designed to generate and increase community involvement in planning a sustainable water future for California. Its goal is to explore the strengths and opportunities of 128 communities in Los Angeles and Ventura counties facing ongoing economic and environmental distress, and to gather input to prioritize and recommend water-related projects based on issues of greatest concern.

WaterTalks will be implemented in three phases. The first phase of WaterTalks outreach events are designed to educate and engage communities in the Los Angeles and Ventura counties facing ongoing economic and environmental distress, empowering them to engage in water planning including subsequent phases of WaterTalks.

WaterTalks aims to ensure that regional water resource management considers the health, safety, welfare, and resiliency of lower-income community members. To do so, WaterTalks is providing a series of community events for the benefit of local residents to do the following: (1) raise questions and concerns about their water-related issues, (2) provide crucial input regarding their community's water needs, possible solutions, and (3) to learn about the State's most current water related topics. These include drinking water, water conservation, flood management, drainage, vector control, access to parks and recreation, and the overall health of our watersheds.

Participation in a WaterTalks Community events will help ensure communities' needs, concerns, questions, and insights become part of the State's future water projects. A schedule of meeting dates and locations is available on the WaterTalks website:

https://watertalks.csusb.edu

#### Clean Water




Clean water is essential to our hydration, food production and sanitation needs.

# Drainage & Vector Concerns



Management of drainage water is important to reduce water related vector-borne diseases.



#### Flood Protection



Flood protection strategies are vital to preventing flooding catastrophes in our counties, cities and neighborhoods.

#### Health & Well-Being



Educate people about their water quality to ensure healthy living.

Green Walkable Neighborhoods & Safe Routes to School



Water is an essential ingredient for shaded, walkable, and healthy streets.

Multi-Objective Parks, Recreation, & Habitats

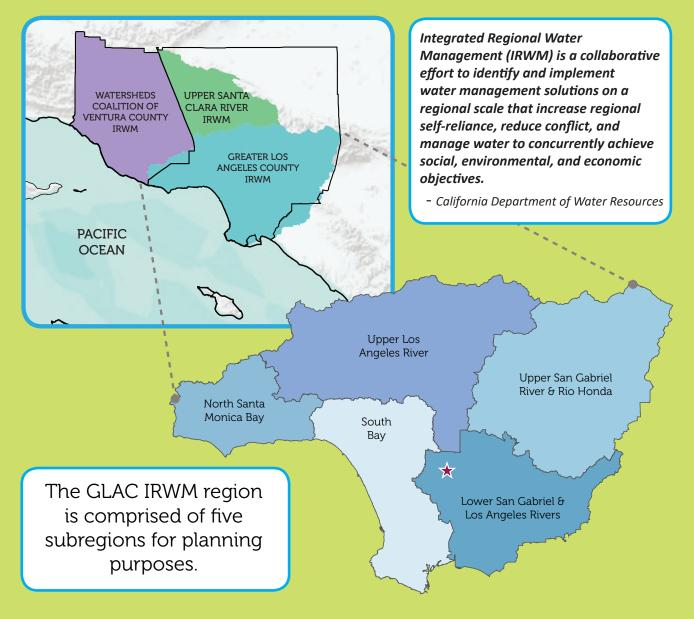


Access to natural resources (i.e. creeks, streams, rivers etc.) and open space directly contributes to public and environmental health.

# **IRWM REGIONS**

HOW DO WE PLAN FOR WATER IN CALIFORNIA? The Integrated Regional Water Management Planning Act (SB 1672, 2002) has provided over \$1.5 billion in State funding dedicated to support and advance integrated, multi-benefit regional projects. WaterTalks supports California's collaborative effort, Integrated Regional Water Management (IRWM), in three of Southern California's planning areas.

- Greater Los Angeles County (GLAC)
- Upper Santa Clara River (USCR)
- Watersheds Coalition of Ventura County (WCVC)



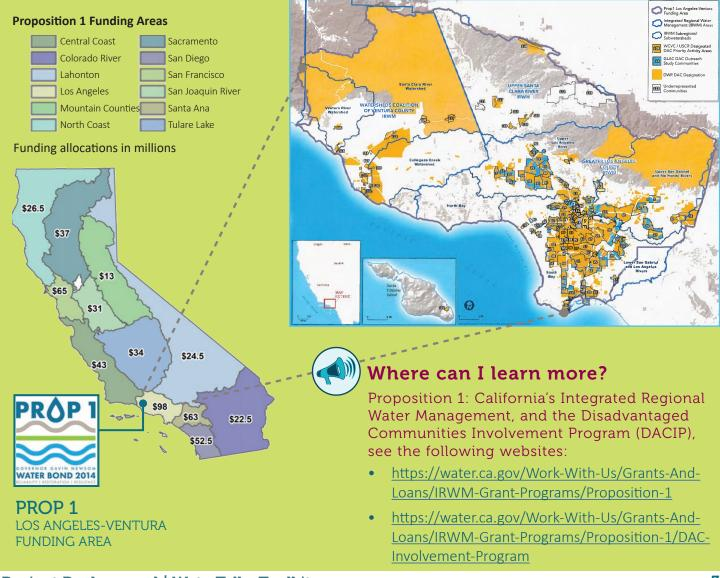


IRWM meetings for GLAC and its subregions are open to the public! To learn more visit: https://dwp.lacounty.gov/wmd/irwmp/

## **PROJECT OVERVIEW**

WaterTalks is funded through the California Department of Water Resources. In 2014, voters approved "The Water Quality, Supply, and Infrastructure Improvement Act" — Proposition 1 — to meet the State's long-term water needs. Proposition 1 funds an array of sustainable water-related projects, including drinking water protection, public water system improvements, water recycling, wastewater treatment, drought relief, emergency water supply management, and watershed protection. The Los Angeles-Ventura Funding Area received \$98 million in Proposition 1 funding, tenpercent (\$9.8M) of which is dedicated to planning and outreach in underserved communities.

WaterTalks is being implemented in three regions in the Los Angeles-Ventura Funding Area. TreePeople, along with the Council for Watershed Health, is engaging communities in activities for the Greater Los Angeles County (GLAC) Region. The California State University's Water Resources and Policies Initiative (WRPI) is involving communities for the Watersheds Coalition of Ventura County (WCVC) and Upper Santa Clara River (USCR) regions. The two teams collaborate with numerous community based organizations to host local WaterTalks community events.



## **FUNDING**

WHAT SOURCES OF FUNDING ARE **AVAILABLE FOR** WATER-RELATED PROJECTS?

In addition to funding from the Regional Water Management Planning Act, Prop 1 and Measure W are potential funding sources to support water-related multi-benefit projects throughout our community. Multi-benefit projects address two or more of the following:

- water quality
- restored and enhanced ecosystems
- stormwater management reliable surface and groundwater supplies
- flood management

## **Proposition 1**

Water Quality, Supply & Infrastructure Improvement Act

**Year:** 2014

Funding Available: \$7.545 billion in bonds in California, including \$98 million in the LA-Ventura Funding Area

What can be funded: water-related projects including surface and groundwater storage, water recycling, and stormwater projects

## Measure W

Safe Clean Water Parcel Tax

Year: 2018

Funding Available: approx. \$300 million per year will be generated by a parcel tax (2.5 cents per square foot of impermeable space on private property in the County of LA)

What can be funded: stormwater capture projects focusing on nature-based solutions



For additional funding resources, please visit:

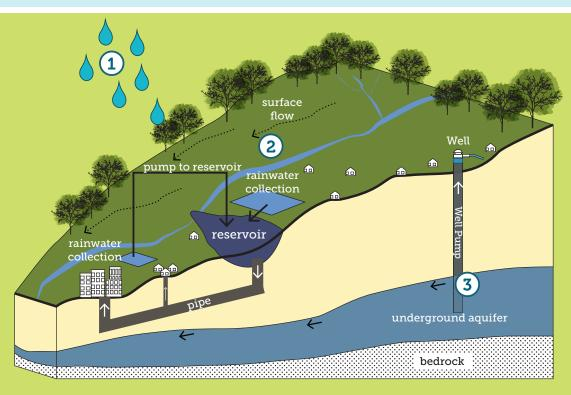
https://www.fundingresource.org/

## SURFACE WATER AND GROUNDWATER

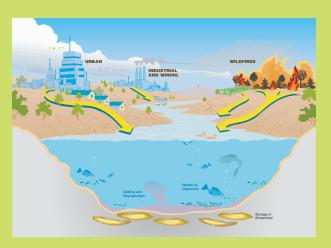
WHERE DOES MY RAINWATER GO?

Rainwater, surface water and groundwater systems are integrally connected.


- 1 Rain falls to the earth and collects on the surface or underground.
- 2 Surface water flows into rivers, streams and reservoirs.
- Groundwater is precipitation that seeps into the earth's soils and rock formations and stored in aquifers. Water can be pumped from underground reservoirs known as "aquifers" using wells.



HOW DO CONTAMINANTS GET INTO OUR WATER? Trash, fecal bacteria, litter, pesticides and herbicides, brake pads from cars, and many other pollutants impact our local streams, rivers, beaches, and groundwater aquifers. An estimated 10 billion gallons of polluted water is flushed into the ocean during a typical storm in LA County.



## WATERSHED



A watershed is a land area that channels rainfall and snowmelt into creeks, streams, and rivers that flow into a common outlet such as reservoirs, bays, or the ocean. There are five major watersheds in the Greater Los Angeles County IRWM region, each of which includes multiple subwatersheds.

Our community is located in the Los Angeles River Watershed, which outlets at the Long Beach Tidal Estuary.

### Our watershed in 3D!



Source: California Natural Resource Agency, 2019; LA County, 2005

# **GROUNDWATER**

WHERE DOES MY GROUNDWATER COME FROM?

A groundwater basin is an aquifer or system of aquifers that stores water beneath the surface. Our community overlies the Coastal Plain of Los Angeles Groundwater Basin, which includes multiple subbasins.

Clay soils or heavily compacted soils, as well as impermeable surfaces, may prevent surface water from infiltrating and reaching groundwater aquifers.



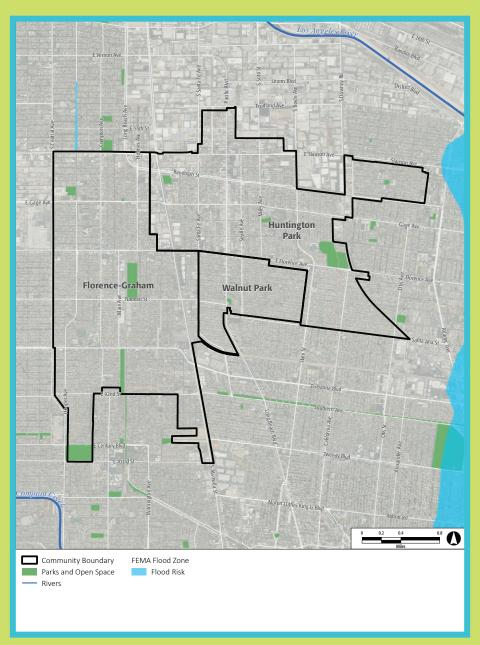
Source: California Natural Resource Agency, 2019; USGS, 2013

# **FLOODING**



The Federal Emergency Management Agency (FEMA) defines flood zones as areas with a 1% annual chance of flooding, also known as the 100-year flood. Areas moderately at risk for flooding have a 0.2% annual chance of flooding, also known as the 500-year flood.

More localized flooding may occur within and beyond FEMA flood zones, and can negatively impact communities.



Note: FEMA flood maps do not indicate this community is at risk of heavy flooding.

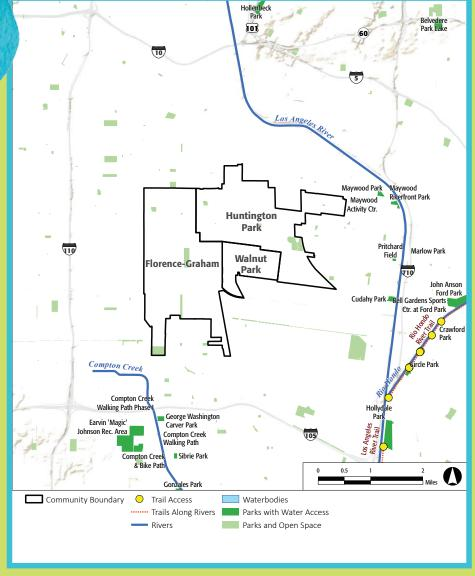
Source: GreenInfo Network 2019; USGS, 2018; FEMA, 2018

# ACCESS TO PARKS AND LOCAL WATERWAYS

HOW CLEAN ARE OUR LAKES, STREAMS, RIVERS, AND BEACHES? Water bodies and the habitats and open space they support can provide places for recreation and respite, contributing to quality of life in our communities. Thousands of visitors swim, wade, kayak, and fish at dozens of freshwater sites located across our region. However, certain contaminants can pose a health risk to those that recreate in and eat fish from our local streams and rivers. Before you recreate, check the most recent water quality reports available through these resources:

- Los Angeles River Water Quality (https://www.lacitysan.org/)
- Heal The Bay's River Report Card (https://healthebay.org/ riverreportcard/)

WHERE CAN I FIND PARKS AND LOCAL WATERWAYS?



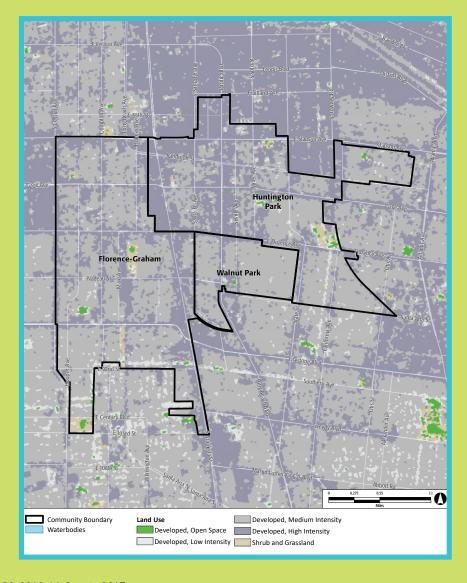
Source: PlaceWorks, 2017; USGS, 2018; LA County 2017

## **EXISTING LAND USE**

HOW DOES LAND USE AFFECT OUR WATER? Land use directly affects how water moves through communities. Land use in urban communities ranges from open space and agriculture to varying levels of development.

Developed land often consists of impervious surfaces, such as asphalt and concrete. When land is paved, water is not able to soak into the ground. Water that flows over the hardened landscape is channeled into the storm drain system and directed into rivers and oceans.

Too much water flowing across the hardened landscape can result in flooding and/or erosion. This untreated water is called urban runoff. Urban runoff, carrying pollutants such as automotive fluids, trash and pesticides, is the biggest source of pollution in our rivers and ocean.



Source: NLCD, 2016; USGS, 2018; LA County 2017

# CAPTURING AND STORING WATER

HOW CAN WE CATCH AND STORE RAINWATER?

Capturing rainwater not only helps keep our waterways and ocean clean, but helps to replenish our groundwater supply and reduce our dependence on imported water.

Potential strategies for catching and storing water include creating rain gardens, bioswales, bioretention ponds; protecting open space; removing hardscape; and redirecting rainwater that falls on rooftops and parking lots into large tanks (cisterns) where it can be stored for later use.







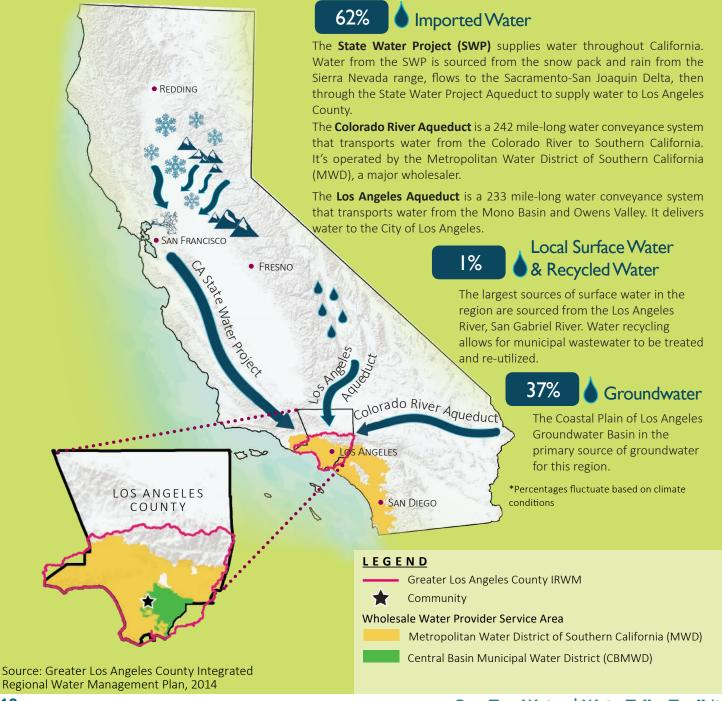




## **WATER SOURCES**

WHERE DOES MY TAP WATER COME FROM?

- The water supply for the Greater Los Angeles County IRWM comes from three main sources: 1) imported water (including the State Water Project, Colorado River Aqueduct, and Los Angeles Aqueduct), 2) local surface water and recycled water, and 3) groundwater.
- Our community is served by the Central Basin Municipal Water District, who receives water from the Metropolitan Water District of Southern California.



## **DRINKING WATER**

HOW MUCH WATER DOES ONE PERSON DRINK?



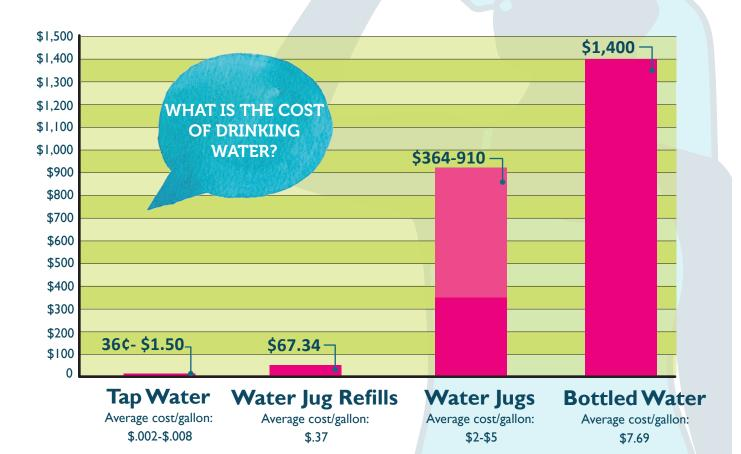




1/2 gallon per day 182.5 gallons per year

# The Cost of Water Depends on its Source!

Annual cost per person (based on 182.5 gallon water consumption /year)



## TAP WATER QUALITY



Water quality testing ensures that our drinking water is safe and meets federal and state drinking water standards. The US Environmental Protection Agency establishes federal standards that determine the maximum concentration allowable for specific contaminants in tap water. In California, the State Water Resources Control Board is responsible for regulating drinking water. While tests are important for identifying potential health issues, the presence of some contaminants does not necessarily indicate the water is unsafe to drink for all populations.

### How do contaminants get into my tap water?

Contaminants can seep into our groundwater or wash into rivers and streams. Common sources of contamination include: naturally occurring chemicals and minerals, agriculture and land use practices, industry, and urban runoff.

### How often is my water tested and reported?

The State Water Resources Control Board Division of Drinking Water (DDW) requires community water systems to publish and make available an annual Consumer Confidence Report. Water agencies collect water samples from designated sampling points or wells quarterly, and report results in the annual report.

### What is my water tested for?

The EPA has set maximum contaminant levels (MCLs) for more than 90 contaminants, and maintains a list of unregulated contaminants that may require thresholds in the future. This includes:

- Microorganisms such as viruses, bacteria.
- Inorganic chemicals such as lead, arsenic, nitrate, copper, and chromium.
- Radiological contaminants from natural radioactivity or human activity such as uranium and radon.
- Pesticides such as 1,2-Dibromo-3-chloropropane (DBCP), 1,2-Dibromoethane (EDB), and 1,2-dicholoropropae.

## What is an exceedance? What happens when there is an exceedance?

An exceedance occurs when a concentration of a contaminant is above the established safe threshold and could potentially cause a threat to human health. When this occurs, agencies are responsible for sending an unsafe water notice to all customers and instructions on how to proceed when using tap water.



## Are Property Owners responsible for water quality?

Water service providers are responsible for providing safe water to water meters, and property owners/landlords are responsible for maintaining water infrastructure from the meter to tap. In some cases, domestic water quality issues result from infrastructure that is the responsibility of the owner/landlord to maintain.

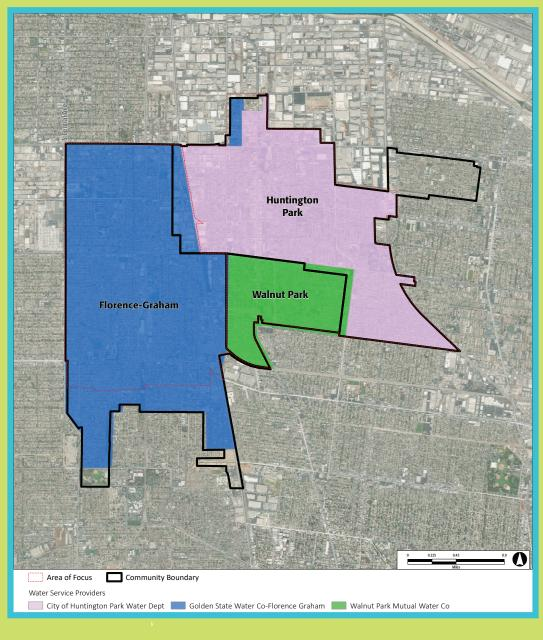


To learn more about water quality in your community, please visit: <a href="https://watertalks.csusb.edu/">https://watertalks.csusb.edu/</a>

## **WATER SERVICE PROVIDERS**

WHO IS MY WATER SERVICE PROVIDER? The seven water service providers that serve our community are listed below, with their water wholesaler identified in parenthesis.

- Golden State Water Co-Florence Firestone-Graham (CBMWD)
- Huntington Park Water Department (CBMWD)
- Walnut Park Mutual Water Co (CBMWD)



Source: Tracking California, 2018; State Water Resources Control Board, 2018

## **WATER SERVICE PROVIDERS**



The table below identifies the primary water source that the Water Service Providers in your community provide to their customers, as well as the average monthly water cost for all households that they serve. In many cases, Water Service Providers serve customers including households outside of your community.

	WATER SERVICE PROVIDERS			
<b>\(\rightarrow\)</b>	Primary Water Source	Total Households Served By Provider	Avg. Cost per Month per household (\$)	Median House Income (MHI) For Customers
Golden State Water CoFlorence Firestone- Graham	CBMWD	15,183	\$96.13	\$35,996
Huntington Park Water Department	CBMWD	12,331	\$49.20	\$41,514
Walnut Park Mutual Water Co.	CBMWD	4,375	\$50.40	\$43,488

Source: Luskin Center Water Atlas, 2015; Tracking California, 2018; American Community Survey 2013-2017, 2018, State Water Resources Control Board, 2019



For additional information about how this data was collected, please visit: <a href="https://watertalks.csusb.edu/">https://watertalks.csusb.edu/</a>



## **Have Questions?**

Contact your local service provider or use the following link(s) to download a water quality report.

### Golden State Water Co.-Florence Firestone-Graham

6252 Telegraph Road Commerce, CA 90040 T. (323) 201-5500 https://www.centralbasin.org/

# **Huntington Park Water Department**

6900 Bissell Street Huntington Park, CA 90255 T. (323) 587-5969 https://www.hpca.gov/76/Water-Sewer-Division

### Walnut Park Mutual Water Co.

2460 E Florence Ave. Walnut Park, CA 90255 T. (323) 585-7321 http://wpmwc.org/



For additional educational resources about your water service provider, please visit: <a href="https://watertalks.csusb.edu/">https://watertalks.csusb.edu/</a>